

A Brief History of Human Footprint Monitoring

Don Page, GIS Analyst

January 30th, 2019



Buffers

The Early Days of Digital Mapping



Provincial Digital Base Mapping Program

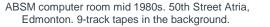


ABSM computer room mid 1980s. 50th Street Atria, Edmonton.




Intergraph Stereo Plotter, Eric Cormack Building, 1980s







Provincial Digital Base Mapping Program

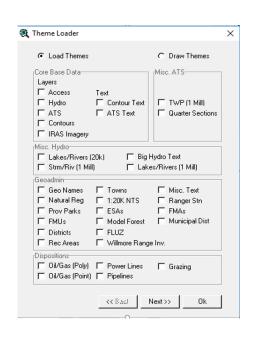


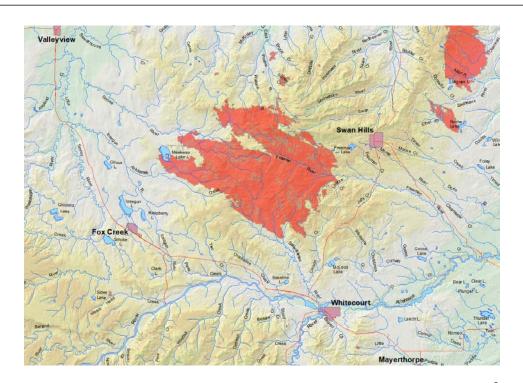
The Virginia Hills Fire

The Base Features Program




Virginia Hills Fire - 1998







The Base Features Program - 1998



IRS Imagery - 5 metres

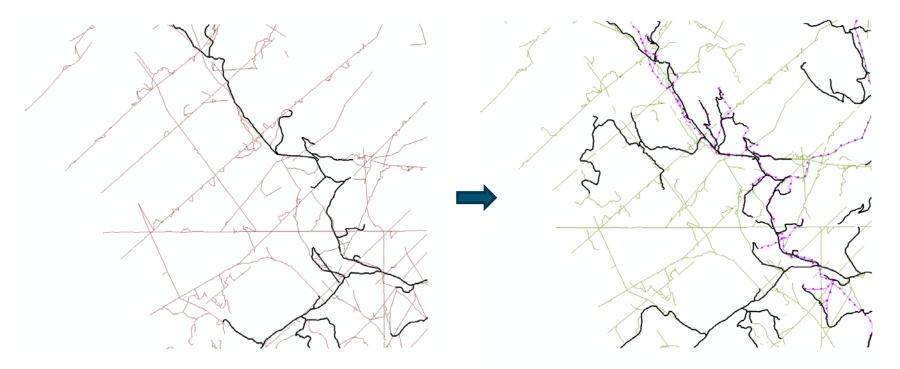
CAD

GIS

Supplemental Data



The Base Features Program - 1998





Today 22% of Roads and 28% of Cutline/Trail originate from PDBM Alberta

Surveys

Digital Integrated Dispositions (DIDs)

Rural Cadastral



Digital Integrated Dispositions - 2005



- Bound
- Footpr
 - 2008



10 SPOT: Copyright 2017 Airbus DS, Licensed by Planet Labs Geomatics Corp., geomatics.planet.com Property data provided by Alberta Data Partnerships Ltd. / AlataLIS Ltd.

AHFMP

Collaboration



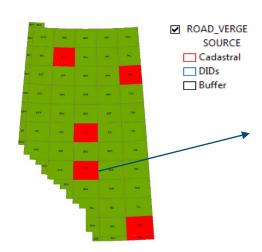
AHFMP - 2014

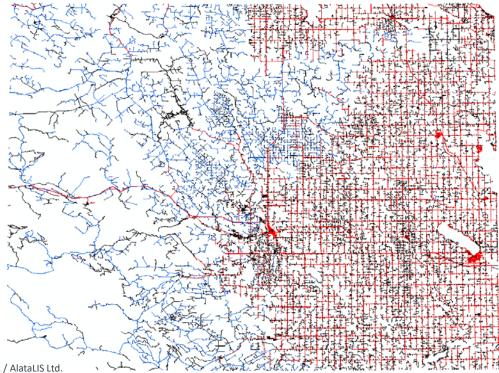
- Started by ABMI
 - Improve ABMI's Footprint data
 - Improve Spatial and Attribute Accuracy
- GOA Provide access to better data and Subject Matter Experts
 - Wells, pipelines, roads, facilities, seismic.
- Collaborate on ideas
 - Includes NGOs



AHFMP

VERGE_SOURCE	PERCENT	ha
Cadastral	42	16,818.9
DIDs	18	7,199.5
Buffer	39	15,567.8







World Class Dataset

Projects Using AHFMP

- Biodiversity Management Framework (Regional Planning)
- Moose Lake Access Management Plan
- Porcupine/Livingstone
- Recreational Opportunity Mapping (ROM)
- Others



"Within these contours are represented the mountains, the lakes, the rivers, the hills, and the prairies out of which the roots of all Albertans grow. This is your heritage and your future. Guard it well."





Questions?



Albertan